

NOT FOR PUBLIC DISTRIBUTION.

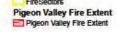
Date saved: 6/02/2019, 0417 hrs

Scale at A3 1:52,511 0 0.25 0.5

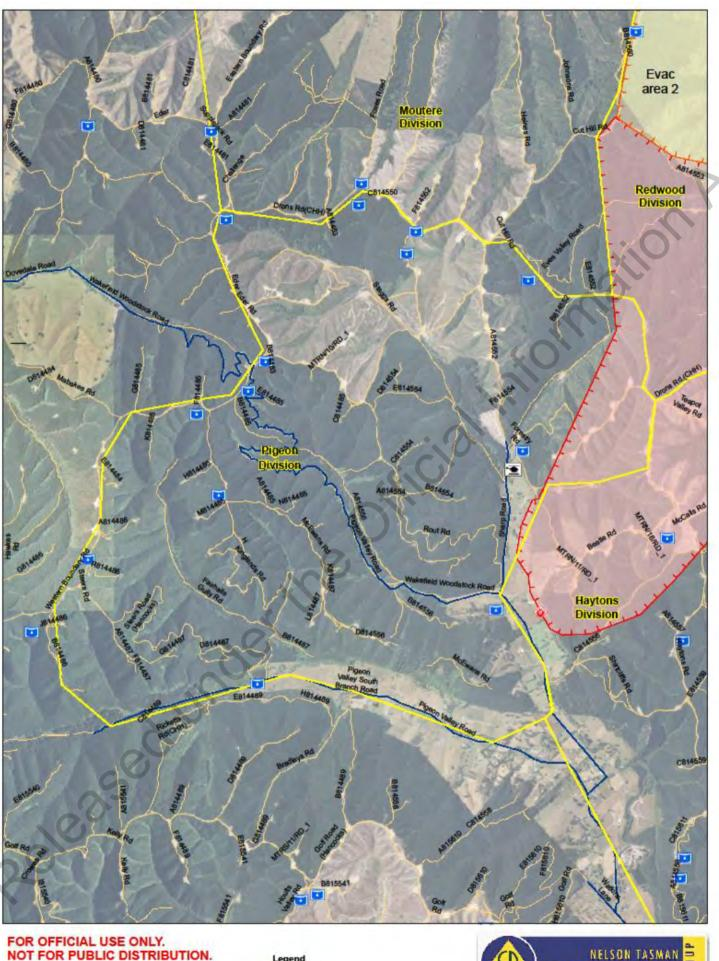




Helicopter base







NOT FOR PUBLIC DISTRIBUTION.

Date saved: 6/02/2019, 0400 hrs Prepared by: kilmenys

0.25

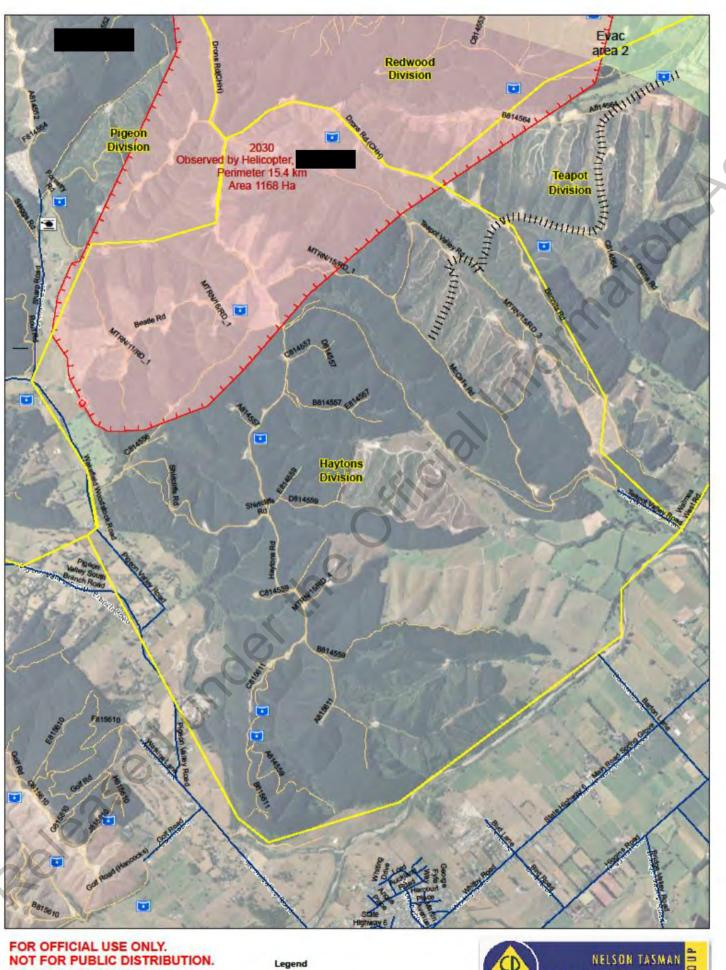
Scale at A3 1:25,000

Waterpoints Fire Origin

Pigeon Valley Fire Extent Estimated based on Police report at Malsey Road

Observed by Helicopter,





Date saved: 6/02/2019, 0346 hrs Prepared by: kilmenys

Coordinate System: NZGO 2000 New Zealand Transverse Mercato Projection: Transverse Mercator Datum: NZGO 2000

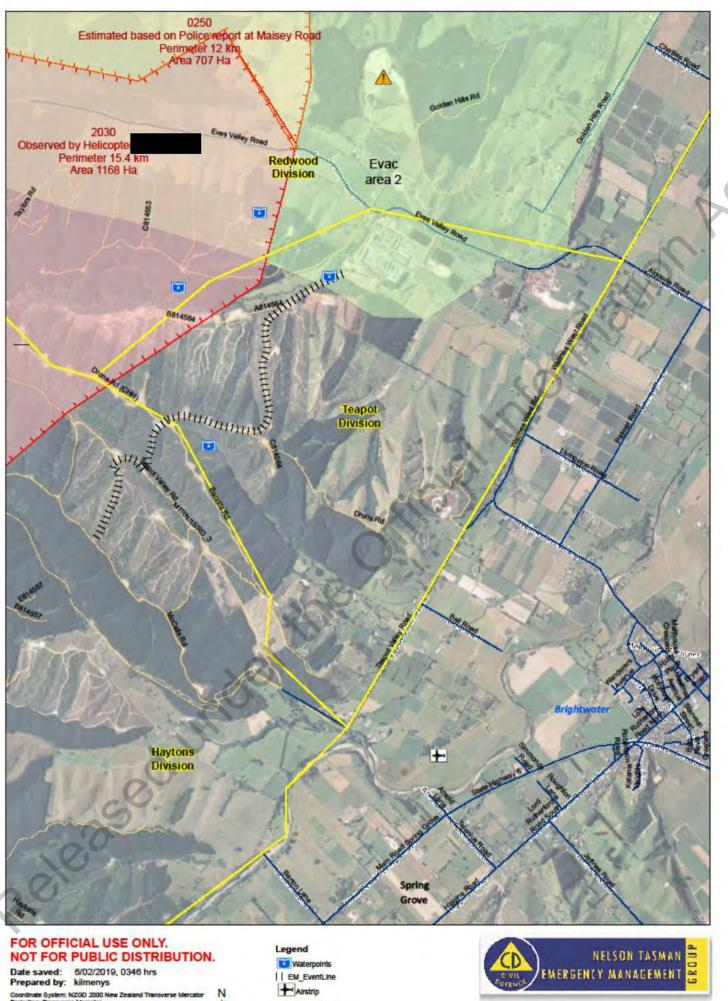
Units: Meter
Sourced from Land Information New Zealand da
Crown convident reserved

Scale at A3 1:20,000

0 0.25 0.5 1

Legend Waterpoints | EM_EventLine Fire Origin Helicopter base FireSectors Pigeon Valley Fire Exten Observed by Helicopter,





Scale at A3 1:20,000



FireSectors Pigeon Valley Fire Extent

Estimated based on Police report at Maisey Road Observed by Helicopter,



Date saved: 6/02/2019, 0346 hrs

Prepared by: kilmenys


Scale at A3 1:30,000 0.25 0.5 Waterpoints

| EM_EventLine

Eves Valley Landfill

Forward Control Point

Pigeon Valley Fire I Estimated based on Police
Observed by Helicopter, Redwood Division



7/2/19 0700-1900 IAP Cover Sheet

INCIDE	ENT ACTION PLAN	
SITUATION REPORT INCIDENT OBJECTIVE ORGANISATIONAL SECTOR ASSIGNMENT OBJECTIVE ORGANISATIONAL SECTOR ASSIGNMENT OF INCIDENT OF INC	LIST INT IMENT LAN PLAN ST AND MAP ORECAST	tion Plan
Approved by Incident Controller:	Signed	7/2/19 1810



Situation Report

RF201

1. Incident Name	2. Operational Period	SITUATION
Pigeon Valley	Date 6 th Feb 2019	REPORT
	Time 1330	RF20
3. Location	4. Vegetation	5. NZ TM Grid Ref.
Pigeon Rd, Eves Valley	Forest/Scrub/Grass/Slash/	41°22'32.51"S
,Tasman		173° 1'31.81"E

6. Assessment

A large scrub/ forest fire is currently burning estimated to be 1870ha at 12:30 hrs with a perimeter of 22km.

Values at risk are life and property, assets.

Confirmed minor property damaged. Unconfirmed reports of potential property losses in Eves Valley and Redwood Valley.

The Eves Valley sawmill is at risk and fire crews are carrying out structural protection on structures. Telecommunications site on the end of Cooks Rd (near Wakefield) is at risk with northerly wind.

Evacuations have occurred in the

- Eves Valley,
- Golden Hills Rd,
- Redwood Valley Rd
- Mallings Rd
- Greenacres Rd

We have confirmed records of 170 households evacuated.

Evacuation of North and South Pigeon Valley, Teapot Valley, Eves Valley, Redwood Park, Malling Rd and Golden Hills Rd.

Notice of potential evacuations in place for Sunrise Valley (top end), Deepdale Rd (Upper Moutere).

Crews are working on most areas on the ground safely and are progressing fire containment due to more favourable weather conditions.

Prepared by	Date:7Feb2019	Time: 1500

1. Pigeon Valley

2. 7Feb2019 0700 to 1900

7. Action taken

14 Helicopters managed fire as requested throughout the day

Firebreaks being located to manage NNE wind change.

More predictable fire behaviour has made the fire ground more accessible for ground crews in particularly on the Northern front. These crews are being tasked with structure protection and controlling the fire when it has spotted onto grassland. Black out work has commenced in this area.

8. Factors

On Tuesday strong winds fanned the forest fire and the fire itself was creating its own extreme fire behaviour. Fire behaviour at night was still very active with highly flammable grass and scrubland carrying the fire. Wednesday day bought a change in wind direction pushing the fire back into the burnt stand areas and changing fire fronts along with more benign fire behaviour from lower temperatures and higher RH.

Light winds and higher relative humidity's have prevailed through the day enabling crews to move into direct attack.

9. Predicted Incident Development

The prevailing weather is supporting fire fighter activities with an increased in containment of existing fire lines. This will continue based on the forecast until unfavourable weather conditions occur. Significant reduction in the rate of spread due to current weather.

10. Prepared by:	Date/Time 16:30 6 th Feb 2019
Authorised by (Incident controller)	

Prepared by Date:7Feb2019 Time: 1500

Incident Objectives RF202

3. Overall Incident Objectives

Protect life (Public and Residents, firefighters)

Protect Property

Identify and keep stakeholders informed

Ensure Firefighter Safety

Identify and protect Critical Infrastructure

Transition to NIMT using shadow process by 1500hrs

Protect Other Assets (Forests, crop etc)

Prepare for significant wind/weather change

Containment lines constructed

- Haytons division; Wakefield cell tower retardant line, Firebreak at the base of the hill in the grass paddock
- Teapot Valley; back up the firebreak around the Eve's Valley Sawmill with retardant
- Redwood Valley; Progress firebreaks during northly winds
- Moutere; Assessing situation and developing a containment plan. Looking to develop a additional firebreak along Eder road and the southern end of Cuthill?

Contain then Extinguish fire

4. Objectives for specified Operational Period

Protect life (Public and Residents)

Identify and keep stakeholders informed

Allow for Firefighter Safety

Sectorise each divisional area

Identify and protect Critical Infrastructure

Transition to NIMT by 1500hrs

Establish High volume Water Supplies

Protect property and critical infrastructure be establishing hard containment lines with heavy equipment or Identify opportunities for laying down retardant ahead of wind change to protect property/infrastructure

Establish trigger points with 3hrs lead-time for evacuations

Prepared by	Date:7Feb2019	Time: 1500
-------------	---------------	------------

Organisation List

3. Incident Control	,	Cell Phone	Radio Ch
Incident Controller	(NIMT)		
Ops Strategy advisor	(MMIT)		
Information Officer			
Safety Officer	(NMIT)		0
Liaison Officer			
4. Agency Representative		Cell Phone	Radio Ch
Lead Agency	FENZ PRFO		
Agency	Police		
Agency	CDEM		
	CDEM Duty Phone		
Agency	FENZ Urban Liason		
5. Planning/Intell Section		Cell Phone	Radio Ch
Planning/Intell Manager			
Situations Unit	(FBAN) (Day)		
9 nuge	(Day) (GIS) (GIS) (Observer) (Observer) +2		
Resources Unit	(EoC)		
3	(Caravan Cneck in)		
Management Support Unit			
Information Unit	3		
Advance Planning Unit			
Technical Specialists Unit			

1. Pigeon Valley

2. 7Feb2019 0700 to 1900

6. Logistics Section		Cell Phone	Radio Ch
Logistics Manager	(NMIT) (Day)		
	(Night)		
Supply Unit			
Catering Unit			
Facilities Unit			
Finance Unit			
Communications Unit	- V.		
Welfare Unit			
Medical Unit			
Ground Support Unit			

7. Operations Section	. 0	ell Phone Radio Cl
Operations Manager		Waimea 1
Deputy Operations Manager		Waimea 1
Ops Planning		Waimea 1
Division Pigeon Commander		Fire 1
Division Hayton Commander		Fire 2
Division Teapot Commander		Fire 3
Division Redwood Commander		Fire 1
Division Moutere Commander		Fire 2
Division Two Commander		
Sector E Supervisor		
Sector F Supervisor		
Sector G Supervisor		1
Sector H Supervisor		
Air Division Commander	(NMIT)	
Air Attack Supervisor		Fire 4
Air Support Supervisor	1 18 2317	Fire 4

Prepared by:	Date:7Feb2019	Time: 1500	

1. Pigeon Valley	2. 7Feb2019 0700	to 1900
Public information section	(NMIT)	
	(NMIT)	
(NI	MIT)	
	(NMIT)	
		20,00
		(0)
	.0	>
	,c.Gi	
	0	
76		
CO.		
ased under the		
Prepared by	Date:7Feb2019	Time: 1500

Prepared by	Date:7Feb2019	Time: 1500
-------------	---------------	------------

 Pigeon Valley 	1.	Pigeon	Valley
-----------------------------------	----	---------------	--------

2. 7Feb2019 0700 to 1900

Sector Assignment

3. Sector	4. Description				5. Division Assigned		
6. Sector Supervisor	Affiliation		Cellp	hone .	Radio Ch		
7. Resources Assigned	this period		<u> </u>			~\O\	
Resource/Crew	Leader	# Pe	rsons	Transport Required	Drop- off Point/ time	Pickup Point/time	
				4	0)		
	,						
×							
8. Sector Assignment /	Special Instruction	ns					
·	2 COLUMNIA C	,					
9. Sector Communicati					Phone	Radio Ch	
Division/Division Cmd		1-1141					
Air Attack Supervisor	·		_				
Safety Officer		······································					

Prepared by Date:7Feb2019 Time: 1500	
--------------------------------------	--

3. Pigeon - Alpha		4.Point of ignition to Dove Saddle					
6. Sector Commander	Affilia	ition		Cellph	one	Rad	io Ch
	Tasm	an VF	RFF			Fire	1
6. Resources Assigned th	his Peri	od		i .	755 a. 210 MARY 2 dat 27 a. 5 a.		1:40
Sector			Supervisor		Crews		Radio Ch
1 Taylors D8 jd850		1x H	EQB				~~
1 Taylors Excavator		1xHE	QB				
Tasman VRFF 6px					8		
1 Smoke chaser + 2px H	ira					Landa Co	
1 Appliance + 5px Hira						THE PERSON NAMED IN	
1 rural tanker 5075				*			
7. Division Assignment/ Protect Life and Propert Keep Residents and Stal change Dozer to establish hard Excavator to Establish h Hoult Valley Rd secon Provide Situation Repor *Laydown Retardant to	keholde contair igh vole nd t to Sit	ers in nmen ume uatio	formed in pro at lines for pro water supplie ons Unit at lea	pperty/in	nfrastructure p i river Baigent	rote	ction
8. Division Communicat					Phone		Radio Ch
Operations Manage							
Air Division Commande	<u>r</u>						

·····			T ' 4500
Prepared by		Date:7Feb2019	Time: 1500
, ,			

3. Haytons – Zulu		4. Point of ignition to Teapot Valley Rd end					
6. Sector Commander	Affiliation		Cellpho	one	Radio Ch		
	DoC Motu	eka			Fire 2	-	
6. Resources Assigned th	nis Period				, , , , , , , , , , , , , , , , , , ,	3	
Sector		Supervisor	•	Crews	Radio C	h	
TLC Bulldozer D7					20		
+ additional dozer							
TLC x2 Excavator				. (
Appleby VRFF 4px				X	9		
Nelson Lakes VRFF 4px							
1x smoke chaser				Lake Rotoiti			
1x appliance			+_(Lake Rotoiti			
2x rural tanker			*. C)		-		
7. Division Assignment/ Protect life and Property Keep Residents and Stake change 1x Excavator establish H 1x Bulldozer for Properte along Haytons Rd Ground crew begin 5m k Provide Situation Reporte along Resident to 100C Lakes Crew	deholders in seholders in sigh Volume y/Infrastruction plackout of t to Situation protect pro	oformed in proceed water Point cture Protect flank ons Unit at le	s Wai-iti ion and E	River end of B stablish hard o	ird Lane		
8. Division Communicati				Phone	Radio Ch		
Operations Manager							
Air Division Commander	<u> </u>		****				

Prepared by:	Date:7Feb2019	Time: 1500
Prepared by:	Date:7Feb2019	Time: 1500

3. Teapot - Yankie		4.Eves Valle	ey Rd to (Golden Hills Ro	d
6. Sector Commander	Affiliation	I VFB/NML	Cellpho	one	Radio Ch
C. Dansauran Ansima al Al					111103
6. Resources Assigned to Sector	nis Perioa	Supervisor		Crews	Radio Ch
1 Taylors Bulldozer D8					
2x Taylors Excavator					
Wakefield 02 VFB 4px			:		
Upper Moutere 321, 32	11			<u> </u>	O
Ngatimoti VRFF					
4x Urban crew				Upper Moute	ere
2x rural tankers					
2x Tankers 10000L Concrete& Metals		(Dow	ner		No PPE No PPE
7. Division Assignment	-	tructions			
Protect life and Propert Keep Residents and Sta	-	nformed in n	onaratio	n for notentia	I north eactarly wind
change	kenoluersi	momieu m pi	eparatio	ii ioi poteiitia	i north easterly wind
Establish High Volume V	Water supp	ly end of Bell	s rd Wai i	ti River with E	xcavator
1x Bulldozer for Propert Eastern Flank/Eder R	A	icture Protect	ion first,	Establish hard	l containment line on
Urban crew for Protecti		•	-	•	quired
Provide Situation Repor			ast every	two hours	
*Laydown Retardant to	protect pr	operties			
8. Division Communicat	ions			Phone	Radio Ch
Operations Manage	er				
Air Division Commande	r				

Time: 1500

Date:7Feb2019

1	1		Ρ	9	O	2
1		1 1		()	27	1

Prepared by

3. Redwood - Xray	4. Golden H	ills Rd to Cu	at Hill Rd	
6. Sector Commander	Affiliation FENZ	Cellphone	2	Radio Ch Fire 1
6. Resources Assigned this Perio	d Supervisor		Crews	Radio Ch
1 Dozer Burson D65 Komatsu?				. 100
1 TLC Excavator			\$(3
AFM 2px				
Wainui VRFF 2px				MACON PLOCATE CALL STATE CO.
- Smoke Chaser				
3 Military Crews				
7. Division Assignment/Special I Protect Life and Property Keep Residents and Stakeholder change Excavator to identify and establi 1x Bulldozer for Property/Infrast Contain fire South of Moutere H Urban crew for protection of Eve Provide Situation Report to Situation Build containment lines where p *Laydown Retardant to protect	s informed in pro sh access for hig tructure Protecti ighway and Wes es Valley Hazard ations Unit at lea tractical in light f	h volume v on assisted t Golden H ous Landfill ist every tw uel areas.	vater supply by ground ills Rd vo hours	in existing ponds
8. Division Communications		P .	hone	Radio Ch
Operations Manager Air Division Commander				

Prepared by:	Date:7Feb2019	Time: 1500	
repared by	Date./iebzo15	000	

3. Moutere – Bravo		4. Cut Hill	Rd to Dove	Hill Saddl	е	
6. Sector Commander	Affiliation		Cellpho	ne	Ra	dio Ch
	Bruce Fore	estry			Fir	e 2
o. kesources Assi gned th	nis Period					X
Sector		Superviso)r	Crev	/5	Radio Ch
Taylors Hitachi 20T Excavator (on site)	}			Taylors		TPFL Ops 2
1 TLC Excavator ?						
1 Taylors Dozer		· · · · · · · · · · · · · · · · · · ·				
1x 3px crew VRFF -						
Brightwater	THE STATE OF THE S					•
2x 4px mid Canterbury?				0.		
			.c.O			
West Coast 4px?						
Brightwater 5071 Appliance 5px)			
7. Division Assignment/ Protect Life and Propert Keep Residents and Stake change Excavator to Identify an 1x Bulldozer for Propert Taylors Excavator to est Sunrise/Heines rd Develop Containment linglan for additional co	y keholders in d Establish y/Infrastruc ablish escap nes from Cu entainment t to Situatio	nformed in phigh volume eture Protect oe route/act at Hill to Ede lines throug ons Unit at l	e water acc ction, sunri cess down er Road wh gh Dovedal	ess to exis se valley, e Supplejach ere safe to e saddle.	sting po establis Valley o do so.	nds h escape routes rd and
8. Division Communicati		***************************************		Phone		Radio Ch
Operations Manage						
Die Diesialan Carana auchter			ı			

Air Operations Plan

3. Personnel and Commu Position		ame	Affiliation	Phone	Radio Cha
Air Div Commander					
Air Attack Supervisor					
Air Support Supervisor					
Lead Helicopter Pilot					1.0
Lead Fixed-Wing Pilot					
. Air Resource Assignme	ents				
Company	Type of Heli	Call Sign	Capacity	Pilot Name	Contact Details
Garden City Helicopters	B4 Squirrel	IWN	1000L		
Marlborough Helicopters	Long Ra\nge	HTA	600L		
Independent Helicopters	Squirrel	IMS IWS	1000L		
Amuri Helicopter	Squirrel	HIM MAD	10001		
Anderson Helicopters	1				
Anderson Helicopters	B2 Squirrel	HKA	1000L		
Christchurch Helicopters	B2 Squirrel	HND	1000L		
Christchurch Helicopters	B2 Squirrel	HFF	1000L		
Mount Hutt Helicopters	Squirrel	HDQ	1000L		
Heli Ventures	Squirrel	IER	1000L		
Beck Helicopters	BellUH1B		1500L		
Beck Helicopters	BellUH1F	V	1500L		
Fixed Wing					
1 TBC 1200hrs	Cresco	OAS			
2 TBC 1200hrs	Airtractor	SKF			
3 TBC 1200hrs		010			
. Location of Filling Poi Name				Reference	20
harp Rd (Divison Pigeor	1)	41 22 03.7 S 17	3 00 55.6 E	Thight Jum	narjes
				,	. 0
ixed Wings:		41 22 39.9 S 17	3 05 04.6 E	Southern Hell	THE HULL
irstrip via Teapot Valley				Garden City	THL
. Safety Notes / Hazard	s / Radio Cov	erage Limitation	S	Garden at	TGF
			HZZ	Garden City	TVR
		Skanour		Helicharter Ne	ton HVX
				Reid Helicopter	
. Air Operations Specia	l Equip or Serv	vice		KOM HOLIMPIO	HEX 10R
	H			Martborough He	di MJ
epared by			eb2019	Time: 1500	

Prepared by

Date:7Feb2019

Time: 1500